# A Review on Semantic Approach using Nearest Neighbor Search

S. Haripriya<sup>1</sup>, A. Brahmananda Reddy<sup>2</sup>, A. Prashanth Rao<sup>3</sup>

<sup>1</sup>(Software Engineering, VNR Vignana Jyothi Institute of Engineering & Technology, India) <sup>2</sup>(Computer Science & Engineering, VNR Vignana Jyothi Institute of Engineering & Technology, India) <sup>3</sup>(Information Technology, Anurag Group of Institutions, CVSR, India)

Abstract: Information retrieval (IR) of acquiring information sources relevant to an information sources from a group or unit. Ontology in IR field is used to represent an official domain description in addition a semantic layer is added to the IRS. The idea depicts in relating semantics on the concepts of ontology using query words. Semantic approach, focus to search effectively by assuming the searchers contextual meaning and purpose the way they occur in terms. It aims to improve the search for hospitals with its specialties relevant to disease given through text analysis. Distance from search location can be viewed in map view. A technique called spatial inverted index to locate multidimensional information and draws algorithms which will acknowledge nearest neighbor queries. Nearest neighbor can locate the hospitals that are closest to a given address.

Keywords: Context, Information Retrieval, Ontology, Semantic Approach, Spatial Inverted Index

#### Introduction I.

Information retrieval activity starts when a user enters a query. To the given query it generates a method called Semantic based approach. The user provides with a phrase or context that is planned to gather or search information that imply an object regarding whichever the searcher is trying to search for. Firstly, it aims to improve the search for hospitals with specialties relevant to disease through text analysis. Secondly, search locations distance can be viewed in map view. Nearest neighbor (NN) either called as parallel search or nearest point search is a problem of searching nearest points. Extracting Nearest neighbor includes conditions on geometric effects of objects. This process can be done by using K nearest neighbor queries (KNN) and Location based services (LBS). KNN solutions are based to show efficient short distances. A well coordinated index (signature files) for distance calculation and query transformation over great distances is used. But this search concentrates mainly on distance metric, but not on text description, i.e. on context of spatial objects in generating the query.

Context retrieval has two important indexing approaches, signature files and inverted files. To manage spatial text queries is to merge two types they are nearest neighbor queries and text extraction. The algorithm places an inverted index for all words, and again builds R\*-tree for each context. The outstanding system is to frame an inverted index above R\*-trees. IR-tree consists of both inverted files and R-tree to generate K best results which are maintained in a ranking scheme and administer location-aware context extraction. IR2-tree which combines signature files and R-tree to address top-k spatial contextual queries. IR2-tree possesses a pitfall of signature file incorrect hits. To eliminate this disadvantage, establish an advanced access system called spatial inverted index to handle with multidimensional data which enhance traditional inverted index.

#### II. **Literature Review**

The semantic search particularly helpful in applications where the user hunts down the model of reasonable occurrences, rather than hunting down "subjective" web pages. That is, the question indicates one or more idea more often than not by utilizing watchwords. These questions are portrayed as exploration hunts. As it were, an occasion of a hub in the model is a hypermedia representation of every page in the application. As a rule, it is additionally helpful for site pages when connected with rich metadata [14].

# **Cluster measure**

To set up between two related idea cases in a connection and the level of comparability is measured. The comparability measure utilized is fundamentally the same to the bunch capacity utilized as a part of, acquired by practicing that capacity for ideas that identify with each other. The likeness between idea occasion Cj and idea case Ck demonstrates the equation below.

$$W(\hat{C}_{j}, C_{k}) = \sum n_{ijk} / \sum n_{ij} - \cdots (1)$$

# **Specificity Measure**

The second measure is like the reverse space recurrence measure [18] broadly utilized as a part of Information Retrieval (inspite of the fact that in I.R. The log capacity is regularly utilized). This measure is

helpful when the client needs to give the semantics of specificity or separation to the connection as mentioned in Table No: 1. The accompanying equation was utilized for the specificity measure:

$$W(C_j, C_k) = 1 / \sqrt{nk}$$
 ----- (2)

Table No: 1 Ranking Results						
Application	TestType	Number Instance	Positive Evaluator			
Website DI	1	20	100%			
Website DI	2	10	100%			
Partinori	1	20	90%			
Partinori	2	10	100%			

Semantics are being incorporated into the search engine of the major search companies. The aim to elucidate doubts regarding the different approaches for ranking results in Semantic Search. An overview of each approach to discuss in brief about them as well as try to give a succinct explanation of the working of the approaches. Further the advantages and disadvantages have been stated wherever possible. The information boom has further aggravated the situation of World Wide Web. Searching has become a complex task. In the purview of overcoming this difficulty has become more important. Semantic Search offers the possible solution to this problem and different approaches of semantics are described in Table No: 2 [15].

Tuble 110. 2 Different approaches of semantics						
Authors	Approaches	Focus	Association Determination	Architecture	Input	Effectiveness
Rocha et al.	Hybrid	Entity	Combination of	Stand Alone	Keyword	Semantically
	Spread	based	Clustering measure and		query	effective
	Activation	Ranking	Specificity			
		_	Measure			
Anyanwu et	SemRank	Relations	Top-K ordering algorithm	Depends on	Query and	Effective on
al.		hip based	and Annotation Path	the	the level of	small set.
		Ranking	Expression	architecture of	result	
				SSARK	required	
				system	search	
Wei et al.	Rank	Entity	Link Analysis	Meta	Keyword	Very effective
		based	Based		query	when compared
		Ranking				to
						PageRank
Lamberti et al.	Relation	Relation	Page relevance	Graph Based	Set of	Effective as it
	based Page	between	and scoring using sub graph	-	keywords,	interprets hidden
	rank	keywords	and ontology graph		concepts	concepts behind
		&				keywords
		concepts				-

 Table No: 2 Different approaches of semantics

A text-free alphabet to define the query expression of accountable by the organization which utilizes a hybrid data extraction for domain data extraction. The organization utilizes domain query elements to aid analysis of template-based specification. In calculation among the new semantic approach (Hakia), crowdsourcing approach (DuckDuckGo) with the trendy research strategy as Google, the system achieve for complex information needs is satisfactorily in retrieving relevant results. A search that arrive on concepts and popular in prescribing drug utilizes social media by epidemiologists conducting alive web application is at present applicable and in usage [16].

Semantic matching in the ontology field results in input query and data. The query and data field extracts occurances from the hybrid technique that is on merging. Semantic matching is focused on queries and information fields, to design the better match and to result the managerial process. Hybrid ontology that correlates to a basic ontology on the semantic web is plentiful to extract the files [17].

 $T(k) = (f \cdot p) + ((m \cdot (1/(1+e-x))/2) - (3))$ 

A client set least backings and chooses about which rules have high backing. Once the standards are chosen, all are dealt with as the same, regardless of how high or how low their backing. In Uniform, whereas in Skew, Zip f distribution is followed by their locations are dispersed. In this system a new way of providing all details of the tablet along with distance to the user. In contrast with the existing system this system shows the efficiency. The system will be helpful for the implementation of the SNNS (Semantic Nearest Neighbor Search) system is designed [8].

The conceptual models and information (e.g., orders, database blueprints, ontologies) may be processed by using chart diagrams. This takes into account the announcement and the arrangement of a bland (semantic) coordinating issue autonomously of particular applied or information models, as done in both COMA and Cupid. A structure like tree, whereas XML schemas, and classifications. Seldom trees are actualworld system, hence, many advanced methods, constructing the chart view as blueprint in a tree description. The access has established semantic matching with two key concepts, specifically:

### The Concept of a label

The label implies the collection of files (data instances) which analyzes and encodes under a label. *The Concept at a node* 

The node describes the set of files (data instances) which would analyze below a node, given as it is in an accurate position in a tree and that it has a certain label [18].

The IR2-Tree and in which way it is managed in the existence of data renew are imported. A dynamic incremental algorithm is implemented to answer spatial keyword queries which uses the IR–Tree. Analytically evaluated technique, that demonstrate its exceptional performance. Plentiful applications lack a web research tool that can adequately aid novel categories of spatial query with a unified context search. Present answers for this questions rather cause restrictive area utilization as a choice can't give ongoing answers. The circumstance is cured by building up an entrance technique called the spatial inverted index (Slindex). It additionally can perform catchphrase enlarged nearest neighbor search all together of many milliseconds of time and not just that the SI-file is reasonably space conservative. In addition, SI-index as established a mechanism of a traditional inverted index, and is promptly in-comparable in an economical search tool which employs enormous parallelism, involve its actual modern merits [2].

#### The KNN Spatial Keyword Query Process Is Shown As Follows:

The input to the query q point, the limit object BO, the k parameter and context word Kw. By the server kNN results are returned is recovered by BO call, Result (). Min-store is H that search implies agreeing its separations to inquiry q. To begin with, the calculation develops the limit cell (BC) of the primary article p1 and analysis if q drops in BC (p1). No more, NN & check generates falls flat where p1 is not main. Something else, p1 is confirmed as the NN principal and adds to the set Visited. The consequent for circle repeats through each items in L (BO from the kNNs) which process the accompanying techniques: 1) if the last neighbor of confirmed article (L[i]) has not been gone but still, that is embedded the into min-load H & the set Visited & 2) that thinks about a following item from the set outcome (L[i+1]) along the highest point H. In the event that are indistinguishable, L[i+1] are checked in following NN. Something else, confirmation comes up short and the system returns false [2].

The IR-tree is used to extract a collection of objects with spatial web. Those groups of objects contain query's and objects are near to the query address & the distances of similar objects are low. The two illustrations of the group keyword query, to search the set of objects that covers query keywords, then the addition of their distances to the query location is reduced. Another one is to search a collection of objects with the query keywords are highest than the distance among an object in a set of objects and query and high distance among two objects in a group of objects is minimum. The Greedy algorithm which uses IR-tree to decrease the search space is an appropriate answer to the described problem is followed. But, some application query contain a small number of keywords, for this exact algorithm is used and it uses the dynamic programming [20]. Cong et al assumed a key based closest neighbor inquiries which are like yet varies in how item's writings assume a part in deciding the consequence of the inquiry. In particular, going for an IR tree, the methodology figures the importance of an item panda question q of the archives. Pertinence to the score of the Euclidean separation in the middle of p and q is then coordinated to figure a general closeness of q to p. Some items which are most noteworthy comparability are restored. Along these lines, an article may in any case be in the question result, despite the fact that its report does not contain all the inquiry watchwords. The technique here accompanies object messages that are used in a Boolean predicate assessing, i.e., any question watchword are absent in the article's record, should not return. Either one of its approaches subsumes the another, no two bode well in various applications. There is no "halfway fulfillment", similar to the method of reasoning behind the methodology. In geographic web look, every website page is doled out a geographic locale that is related to the site page's substance [7]. Based on the pair of actual data and synthetic always the dimensionality 2, consists of integers from 0 to 16; 383 with all axis. The category consists of two synthetic data sets: Skew and Uniform, in contrast of the appropriation information focuses, & on either it is a relationship among the spatial conveyance and articles' content archives. In particular, every information of 1 million focuses in a set. The areas are consistently appropriated though in Skew, in Uniform, they take after the Zipf dissemination.

For two sets of information, the dictionary consists of words 200, and every word shows up in the content reports of 50k focuses are described in Table No: 3. The distinction is the relationship with focuses of words is totally irregular in Skew, while in Uniform, there is an example of 'word-region' focuses which are spatially near have practically indistinguishable content reports [7].

	Number of points	Dictionary size	Average no of objects for each word	Average no of words for each object
Uniform	1000000	200	50000	10
Skew	1000000	200	50000	10
Census	20847	292255	33	461

 Table No: 3 Dataset Statistics

The reverse nearest neighbor queries together with notion of keyword search. An IUR (Intersection Union RTree) is a combinational index tree that answers the Reverse Spatial Textual k Nearest Neighbor (RSTkNN) query that effectively associates location closeness with text is proposed. A branch & bound algorithm which is established on the IUR designed. Further increase the query process, they proposed enhanced alternative of the IUR-tree known as the cluster IUR-tree and both analogous optimization algorithm [4].

#### **Enhanced Text clustering IUR-tree**

In the reprocessing stage, aggregate each database objects are grouped as C1... Cn as indicated by their content similitudes. A Cluster IUR-tree (CIUR-tree) expand each IUR-tree hub by the group data to create a cross breed tree. CIUR-tree is manufactured in light of the spatial vicinity as done in the IUR-tree. Nonetheless, every hub of a CIUR-tree incorporates another passage as (ID: N) ClusterList, where ID is the group id and N is the quantity of objects of bunch ID in the hub of a subtree. The layer of ClusterList above C Parent overlaps the lower layer C Child i.e, C Parent.

$$N = \sum_{i=1}^{M} CChildj. N$$
 ------ (4)

Here, the no of children in a tnode is M [4].

Another system for productive nearest neighbor search in an arrangement of high-dimensional focuses. The system depends on the pre-calculation of the arrangement space of any subjective closest neighbor. Relates the calculation of the information focuses of the Voronoi cells. As Voronoi cells may turn out to be fairly perplexing while going to higher measurements, another calculation as the guess of Voronoi cells high-dimensional utilizing an arrangement is least bouncing rectangles. In spite of the fact that strategy depends on a pre-calculation arrangement area, it is alterable, i.e., it underpins and inserts new information focuses. At last appeared in an exploratory assessment that method is effective for different sorts of information and unmistakably outflanks the best in class nearest neighbor algorithms [1].

Def 1. (Voronoi Cell, Voronoi Diagram)

Voronoi Cell(A) = { $x \in Rd | \forall (pi \in A) \forall (pj \in DB \setminus A): d(x, pi)$ } ------(5)

The order m Voronoi figure of the DB is described as

Voronoi Diagramm (DB) = (VoronoiCell (A) $|A \subset DB \land |A| = m$ } -----(6)

Order 1 of a Voronoi Cells, also known as NN-cells (Fig.1b)

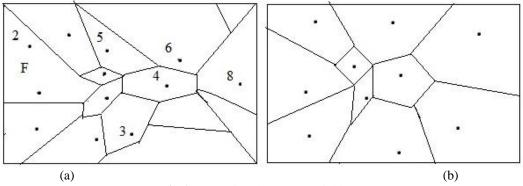


Fig.1 Voronoi and Nearest Neighbor

Def 2. Nearest Neighbor cell, Nearest Neighbor figure

For each point with a distance operation, the Nearest Neighbor cell of P is described as

Nearest Neighbor cell (P) =  $d: \mathbb{R}^d \times \mathbb{R}^d \longrightarrow \mathbb{R}^+_0$ ------(7)

 $\{x \in DS | \forall (p \in DB \setminus \{P\}): d(x, P) \le d(x, P) \} \quad ----- (8)$ 

NN figure, db of the points DB is given as

 $(DB) = \{NN Cell(P) \mid P \in DB\} \quad -----(9)$ 

As mentioned in Def 2, the addition of amount of each Nearest Neighbor Cells is the figure of the data space :

 $\sum_{i=1}^{N} amt(NN - Cell_i) = amt(DS) \quad -----(10)$ 

Def 3. (MBR approximates of Nearest Neighbor cells)

The APPR<sub>MBR</sub> of a NNC is the minimum bounding rectangle

MBR=(11,h1,....,ld,hd) of NNC, i.e. for I = 1,....,d:

 $L_i = \min\{P_i | P \in NNC\}$  and  $h_i = \max\{p_i | p \in NNC\}$ -----(11)

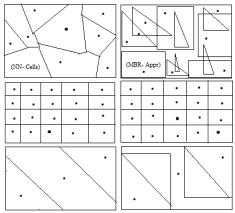


Fig. 2: NN-cells and their MBR-approximations

Outlined an algorithm to process the briefest ways between all the vertices in the system and utilizing a most limited way quad tree to catch spatial rationality. With the calculation, the briefest ways between all conceivable vertices can be figured to answer different kNN questions on a given spatial system. In any case, all the aforementioned procedures, essentially centered on the separation metric. Content depiction (keyword) of spatial items in their question assessment procedures are not considered [6].

The aggregate spatial keyword query, introduced the new issue of recovering a gathering of spatial items, and each connected with an arrangement of catchphrases. Estimation calculations with provable guess limits and correct calculations to tackle the two issues are produced [3]. Consider S, an arrangement of keywords. Catchphrases might catch client inclinations or utilized venture accomplice abilities, contingent upon the application. Give D a chance may include in a database comprising of m spatial objects. Every article D in o is connected among an area  $o.\lambda$  & an arrangement of catchphrases  $o.\psi$ ,  $o.\psi \subset S$ , that portray the item. Assume spatial gathering catchphrase question  $q = \langle q.\lambda, q.\psi \rangle$ , where  $q.\lambda$  is an area and  $q.\psi$  speaks to an arrangement of watchwords. The spatial gathering watchword inquiry finds a gathering of items  $\chi$ ,  $\chi \subseteq D$ , such that the cost Cost( $\chi$ ) and such that Ur $\in$ \_r. $\psi \supseteq q.\psi$  is minimized. To present cost capacities give an arrangement of items  $\chi$ , the cost capacity has both weighted segments:

 $Cost(q, \chi) = \alpha C1(q, \chi) + (1 - \alpha)C2(\chi)$ ------(12)

where  $C1(\cdot)$  is subject to the separation of the items in  $\chi$  to the inquiry article and  $C2(\cdot)$  describes the between item removes among the articles in  $\chi$ . This sort of cost capacity is fit for communicating that outcome item ought to be close to the inquiry area ( $C1(\cdot)$ ), that the outcome articles ought to be close to each other ( $C2(\cdot)$ , it has two perspectives which gives distinctive weights ( $\alpha$ ). Assume instantiations of the two cost capacity Cost( $q, \chi$ ) which trust coordinates that are planned applications well.

**TYPE1 cost capacity:**  $Cost(q, \chi) = \Sigma r \in (Dist(r, q))$  ------(13) The cost capacity is the addition of the distance among every object in  $\chi$  with the query address. Which can fit for the system of an object is used to fit the query address, therefore approaching or the searching of a system.

#### TYPE2 cost capacity:

### $\operatorname{Cost}(q, \chi) = \alpha \max r \epsilon_{(\text{Dist}(r, q))} + (2)(1 - \alpha) \max r 1; r 2 \epsilon_{(\text{Dist}(r1, r2))} - \dots - (14)$

An efficient method for top-K spatial query is proposing an indexed IR2-tree which combines signature data and R-tree to confess keyword research for spatial points that have finite no of keywords. Using IR2-tree an effective increment algorithm is implemented to state the spatial quering keyword [10].

SI-Indexing is produced that is an index method that may solute the keyword with a query point. SI-index method in minute seconds that decreases the computation cost and produce the solution also with this, the secure area position algorithm by the answer rotating area query with key is produced. To answer queries like unified spatial key queries, query with distinctive extent of continuous or spatial keyword with query or many exact locations may be found in seconds with association of distinct methods [19].

Exact algorithm and Approximate algorithm, IR-Tree: This method is used to extract a set of keywords and objects which are closest to the keyword location by a set of spatial web points where the minimum similar object distances have the keywords concealed. Method addresses instantiation that group keyword query. First is to search the set of objects that enclose the words with the addition of their distances to the keyword is lower. Second is to search a set of objects that covers the query which adds the maximal distance among an object in a set of objects and distance among two objects in a set of objects is lowest. Both of these sub problems are NPcomplete. Greedy algorithm is used to provide an approximation answer to the issue that uses the spatial query indexing Information Retrival-tree to reduce the search area. But in some application query does not contain a large number of keywords, for this exact algorithm is used that uses the dynamic programming [12].

A methodology that figures the importance between the article and a question of the reports. This pertinence is then consolidated with the Euclidean separation in the middle of article and inquiry to ascertain a general closeness of the item to question [11]. A area mindful top-k text retrieval (LkT) question recovers database D in k objects for a given inquiry Q where as their areas are nearest to the area determined in Q and their printed depictions are the most pertinent to the keyword in Q. Here inquiry Q = (loc, keywords) where Q.loc is an area descriptor and Q.keywords is an arrangement of watchwords, the articles returned are positioned by positioning capacity  $f(D\epsilon, P(Q.keywords|O.doc))$ , where D $\epsilon$  is the Euclidian separation in the middle of Q and O and P(Q.keywords|O.doc) is the likelihood of producing question Q.keywords from the dialect models of the reports, which will be utilized to rank the items. In particular, given a question Q and a record O.doc, the positioning capacity for the inquiry probability dialect model is as per the following:

 $P(Q.keywords|O.doc) = t \in Q.keywords \prod p^{(t|\theta O.doc)}$ -----(15)

Geometric properties in meeting a query for searching the nearest neighbor along with text play are a key role. The special features with documents or signature files of the latest SI-Index approach. It is believed that an exhaustive list of Nearest Neighbor Search as reported is provided [13].

#### **Approximation Algorithm**

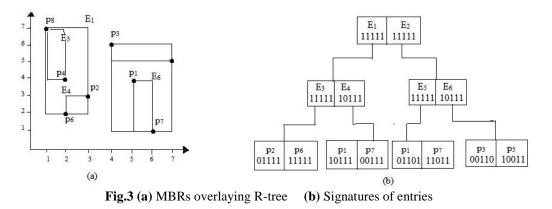
The primary NP-finished is a small problem by lessening from the Weighted Set Cover (WSC). The lessening in the confirmation is guess safeguarding. Along these lines, the guess properties of the WSC issue persist the issue. For the issue of WSC, Hk-estimate calculation for the weighted k-set spread it is realized that a voracious calculation, where  $Hk = \sum k i=1 \ 1 i$  is the k is the quantity of inquiry keywords, k-th consonant number issue. In this way, we can adjust the eager calculation to prepare the spatial gathering catchphrase question. The key of the line is the expense of every component and as the order and levels are shown in the below Table No: 4.

below Table No: 4. Figure out the cost of an object o is by  $\frac{\text{Dist}(q,o)}{|0.\psi \cap qs.\psi|}$ ; ----- (16) Figure out the cost of a node entry e is by  $\frac{\text{minDist}(q,e)}{|e.\psi \cap qs.\psi|}$ ; ---- (17) here minDist<sub>(q, e)</sub> views the minimum distance among q & e.

Matcher name	Execution	Approximation	Matcher type	Schema info
	Order	Level		
Prefix	2	2	String Based	Labels
Suffix	3	2	String Based	Labels
Edit distance	4	2	String Based	Labels
N-gram	5	2	String Based	Labels
Text Corpus	13	3	String Based	Labels + Corpus
WordNet	1	1	Sense Based	Wordnet senses
Hierarchy	1	3	Sense Based	Wordnet senses
distance				
WordNet Gloss	6	3	Gloss Based	Wordnet senses
Extended	7	3	Gloss Based	Wordnet senses
WordNet Gloss				
Gloss	8	3	Gloss Based	Wordnet senses
Comparison				
Extended Gloss	9	3	Gloss Based	Wordnet senses
Comparison				
Semantic Gloss	10	3	Gloss Based	Wordnet senses
Comparison				
Extended	11	3	Gloss Based	Wordnet senses
semantic gloss				
comparison				

Table No: 4 Approximation Levels

An effective index(distance signature) for separation calculation and question handling over long separations are proposed. A strategy discretizes the separations in the middle of items and system hubs into classes and afterward encodes these classifications to execute the kNN look process, with a specific end goal to accelerate kNN search [5].



The introduction of hybrid indexing structure bR-tree, that associates the bitmap ratio and R-tree to generate m-nearest keyword inquiry arrival the spatial nearest objects identical keywords m. They utilized a priori based search strategy that successfully reduces the search space and also proposed two monotone constraints, distance mutex and keyword mutex to help effective pruning [9].

A framework for spatial keyword query that can method GIR system and concentrate on categorization methods. It offers a framework for Geo- graphic data Retrieval (GIR) Systems in query generation. Develop a unique categorization structure referred to as KR\*-tree that taking the collective delivery of keywords in area and far increase act over prasent index structures. Practically to the present solutions on actual GIS datasets display the efficient methods are correlated [21].

# III. Conclusion

Contextual search that is integrated with efficiency supports novel varieties of abstracting queries are seen for calling a search engine in many applications. The current answers to the queries may acquire precaution area uses or are inadequate to produce actual solutions. Now days it is important to know the hospital's specialties and the services that are offered from them. The work uses contexts as diseases a query and searches for the hospitals that offers the given disease and displays the specialized hospital with its distance. It uses the following approaches remedied the situations by, semantic based search along with ontology and a spatial inverted index. Semantic approach assumes several points, counting context search of location. SI-index, still has the capacity to achieve NN search in few seconds of time but also fairly space economical.

#### References

- Rosslin, John Robles, Fast Nearest-Neighbor Search Algorithms Based on High Multidimensional Data, Asia-Pacific Journal of Multimedia Services Convergence with Art, Humanities and Sociology, Vol.3, No.1, 2013, pp. 17-24.
- [2] K.Shiva Krishna, Fast Nearest Neighbor Search With Keywords, International journal of Computer Science and Mobile computing. Vol.3 Issue.9, 2015, pg.340-350.
- [3] Cao, G. Cong, C.S. Jensen, and B.C. Ooi, Collective Spatial Keyword Querying, Proc. ACM SIGMOD Int'l Conf. Management of Data, 2011, pp. 373-384.
- [4] J. Lu, Y. Lu, and G. Cong, Reverse Spatial and Textual k Nearest Neighbor Search, Proc. ACM SIGMOD Int'l Conf. Management of Data, 2011, pp. 349-360.
- [5] Hu et al, An Efficient index, International journal of Computer Science and Mobile computing, Vol.3 Issue.9, 2014 pg. 340-350.
- [6] Sam et al, An algorithm to compute shortest path, International journal of Computer Science and Mobile computing, Vol.3 Issue.9, 2014, pg. 340-350.
- [7] Yufei Tao and Cheng Sheng, Fast Neighbor Search with Keywords, *IEEE Transactions on Knowledge and Data Engineering*, Vol.26, No.4, April 2014.
- [8] Pawar Anitha R, Designing of Semantic Nearest Neighbor Search, An international journal of advanced computer technology, Volume-IV, Issue- II, 2015.
- D. Zhang, Y.M. Chee, A. Mondal, A.K.H. Tung, and M. Kitsuregawa, Keyword Search in Spatial Databases: Towards Searching by Document, *Proc. Int'l Conf. Data Eng. (ICDE)*, 2009, pp. 688-699.
- [10] I.D. Felipe, V. Hristidis, and N. Rishe, Keyword Search on Spatial Databases, Proc. Int'l Conf. Data Eng. (ICDE), 2008.65. IEEE, 2008, pp. 656-665.
- [11] G. Cong, C.S. Jensen, and D. Wu, Efficient Retrieval of the Top-k Most Relevant Spatial Web Objects, PVLDB, vol. 2, no. 1, 2009, pp. 337- 348.
- [12] Anjum Zareen and Saktel Priti, Survey on Nearest Neighbor Search for Spatial Database, International Journal of Computer Science and Information Technologies, Vol. 5, No. 6, 2014, pp. 7101-7103.
- [13] C. Usha Rani and N. Munisankar, Spatial Index Keyword Search in Multidimensional Database, International Journal of Computer Science and Information Technologies, Vol. 5, No. 5, 6468-6471, ISSN: 0975-9646, 2014.
- [14] Cristiano Rocha, Daniel Schwabe and Marcus Poggi de Aragao, A Hybrid Approach for Searching in the Semantic Web, Proceedings of the 13<sup>th</sup> international conference on World Wide Web, 2004, pages 374-383.
- [15] Darshan Bhansali and Harsh Desai, A Study of Different Ranking Approaches for Semantic Search, International Journal of Computer Applications (0975 – 8887), Volume 129 – No.5, November 2015.
- [16] Delroy Cameron, Amit P. Sheth, Nishita Jaykumar, Krishnaprasad Thirunarayan, Gaurish Anand, and Gary A. Smith, A Hybrid Approach to Finding Relevant Social Media Content for Complex Domain Specific Information Needs, PMC, Dec 1-2015.
- [17] K. R. Uthayan and G. S. Anandha Mala, Hybrid Ontology for Semantic information Retrieval Model using keyword Matching indexing System, *The Scientific World Journal, Article ID 414910*, 2015, 9 pages.
- [18] Fausto Giunchiglia, Mikalai Yatskevich, Pavel Shvaiko, Semantic Matching: Algorithms and Implementation, Journal on Data Semantics IX, Volume 4601 of the series Lecture Notes in Computer Science, 2007, pp 1-38.
- [19] Komal K. Chhajed, Single and Multiple point Spatial Queries Supporting Keywords for Searching Nearest Neighbors, International Journal of Computer Applications (0975 – 8887) Volume 110 – No. 7, January 2015.
- [20] SayaliBorse, Nearest Neighbour Search With Keywords In Spatial Databases, International Journal of Innovative Research in Science, Engineering and Technology, Vol. 4, Issue 11, November 2015.
- [21] Minojini N, Gayathri R Krishna, Rekha A, Sowmiya A P, Dynamic Nearest Neighbor Search With Keywords, International Journal of Advanced Research in Computer and Communication Engineering Vol. 4, Issue 3, March 2015.